

# Object-based (ensemble) verification of radar reflectivities on the convective scale

MesoVICT Final Workshop 08.07.2019 – 09.07.2019

<u>Michael Hoff</u>

E-Mail: michael.hoff@dwd.de

#### The entire SINFONY project

Director: Ulrich Blahak, Julia Bachmann

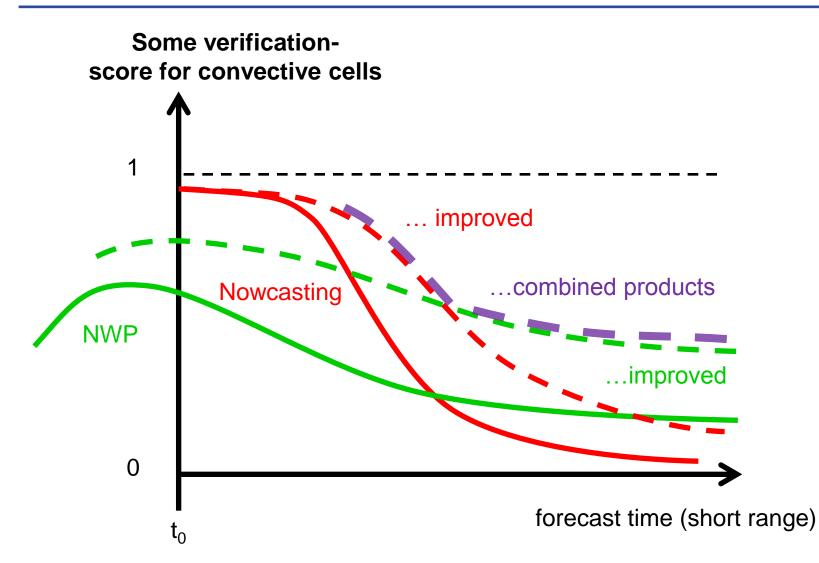
**Orchestra & Choral:** Lilo Bach, Elisabeth Bauernschubert, Robert Feger, Kathrin Feige, **Michael Hoff**, Markus Junk, Alberto De Lozar, Lisa Neef, Rafael Posada Navia Osorio, Martin Rempel, Markus Schultze, Sven Ulbrich, Christian A. Welzbacher, Elisa Akansu, Mareike Burba, Julia Keller, Kobra Khosravian, Michael Buchhold, Felix Fundel, Kathleen Helmert, Marcus Paulat, Roland Potthast, Christoph Schraff, Axel Seifert, Kathrin Wapler, Manuel Werner













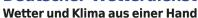




### **Observation: 3D volume radar data**

**Deutscher Wetterdienst** 

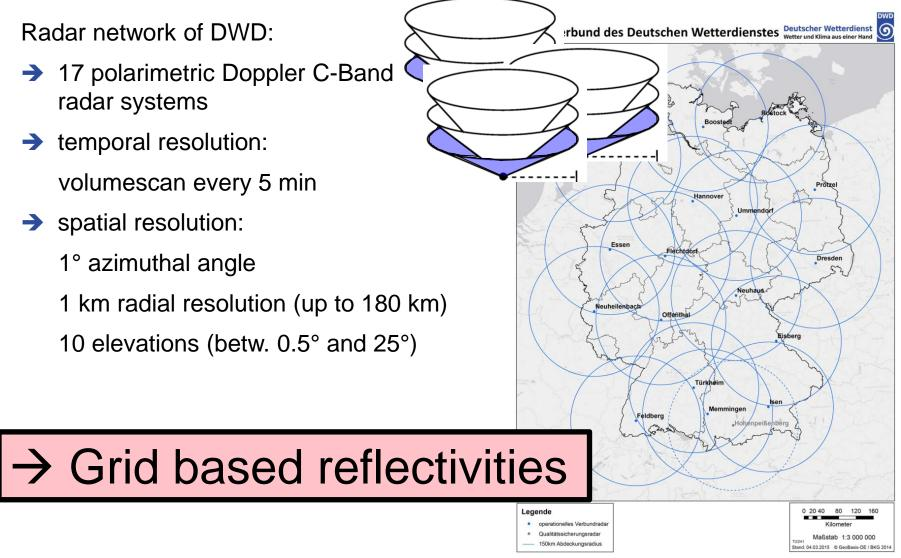
3



Radar network of DWD:

- → 17 polarimetric Doppler C-Band radar systems
- → temporal resolution: volumescan every 5 min
- spatial resolution:
  - 1° azimuthal angle
  - 1 km radial resolution (up to 180 km)

10 elevations (betw. 0.5° and 25°)







DWD uses different methods for nowcasting (0 - 2 h) and shortest-range NWP (2 - 12 h)

- → Nowcasting:
  - → purely deterministic
  - → quite fast after initiation, forecasts every 5 min
- → Shortest-range NWP:
  - deterministic and ensemble with 2.2 km mesh size (COSMO-D2 /- EPS)
  - → new forecasts ~1 1,75 h after initiation, forecasts every 3h (1h data assimilation-cycle)
- focus on radar reflectivities
  NWP: radar forward operator EMVORADO simulates reflectivities on radar grid



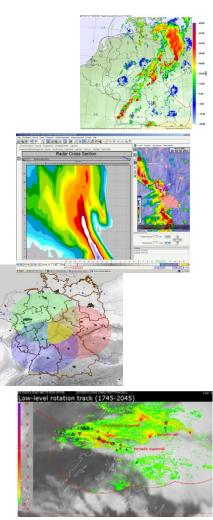


### **Developments in nowcasting**



#### Estimation of uncertainty in nowcasting

- adapt ensemble concept in nowcasting (grid-based and object-based)
- use of uncertainty information from NWP ensemble
- earlier detection of developments of heavy thunderstorms
  - 3D detection and tracking of convective cells
    KONRAD3D
- Prediction of development- and weakening tendencies
  - life cycle of convective cells
  - use of information from NWP-RUC about environmental conditions





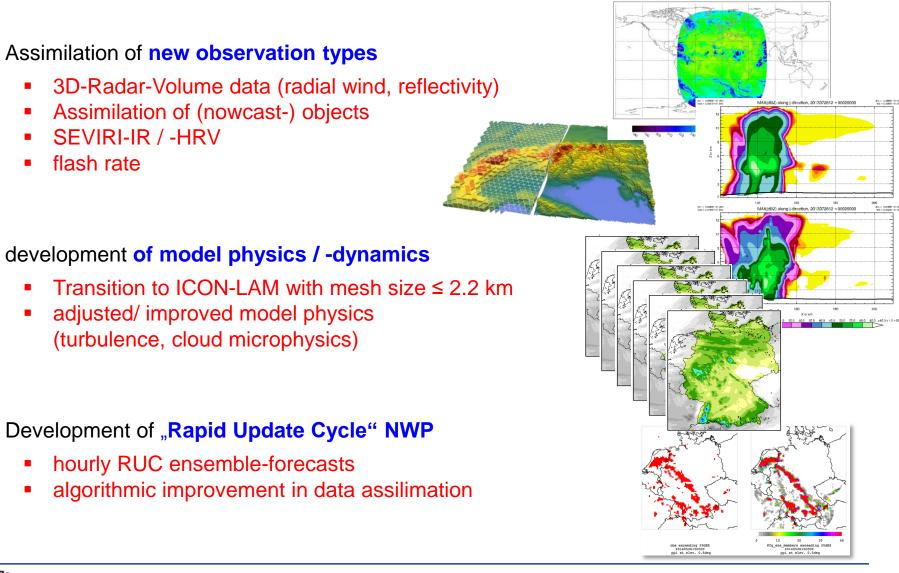




### **Developments in NWP**

**Deutscher Wetterdienst** Wetter und Klima aus einer Hand







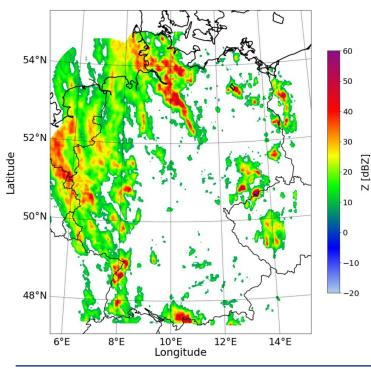




### **Combined products from NWP and NWC**

#### General meteorological situation

- consideration of the whole domain
- development tendencies of precipitation fields




#### $\rightarrow$ area-based approach

#### Significant meteorological events

**Deutscher Wetterdienst** 

Wetter und Klima aus einer Hand

- consideration of convective cells (objects)
- tendency of object attributes
- $\rightarrow$  object-based approach







- During SINFONY pilot project (setting up the system during first 4 years) **→** 
  - → verification information mainly used from <u>developers</u>.
  - $\rightarrow$  different setups depending on the users request, e.g. interested in intensity error? displacement error? etc.  $\rightarrow$  respective score







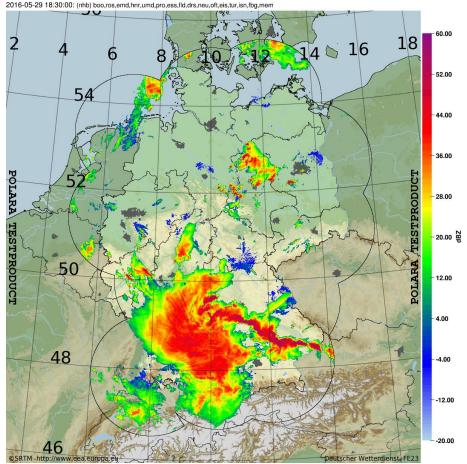
### Test case period 26.5. - 25.6.2016

**Deutscher Wetterdienst** Wetter und Klima aus einer Hand



- Time period with nearly permanent severe convective events
- Braunsbach- / Simbach floods: slow-moving intense convective systems, several fatalities, large damage to entire



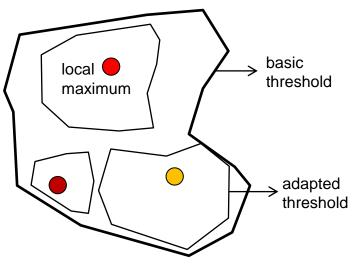




**Deutscher Wetterdienst** Wetter und Klima aus einer Hand



## KONRAD3D cell detection



**Figure 1:** Adaptive thresholding procedure to extract 2D-cells in each radar sweep. First, a basic threshold is applied to extract intense regions. Within these regions, disjoint features around local maxima are extracted.

**Figure 2:** 2D-cells from different elevations from different radar sites grouped together to one 3D-cell.

brojection contour polygon

**Figure 3:** A projected contour polygon w.r.t. 2D regular grid is calculated.



Figures by Manuel Werner (DWD)







### Median of Maximum Interest (MMI)

- → Object-based score from MODE (Davies et al. 2009)
  - → Fuzzy-Logic, takes several attributes between fcst and obs into account
  - → should mimic the decision process of a forecaster

- → What is an interest value?
  - $\rightarrow$  given is an object pair j
  - → interest value describes how similar both objects are
  - $\rightarrow$  to evaluate this, one takes "*M*" attributes into account

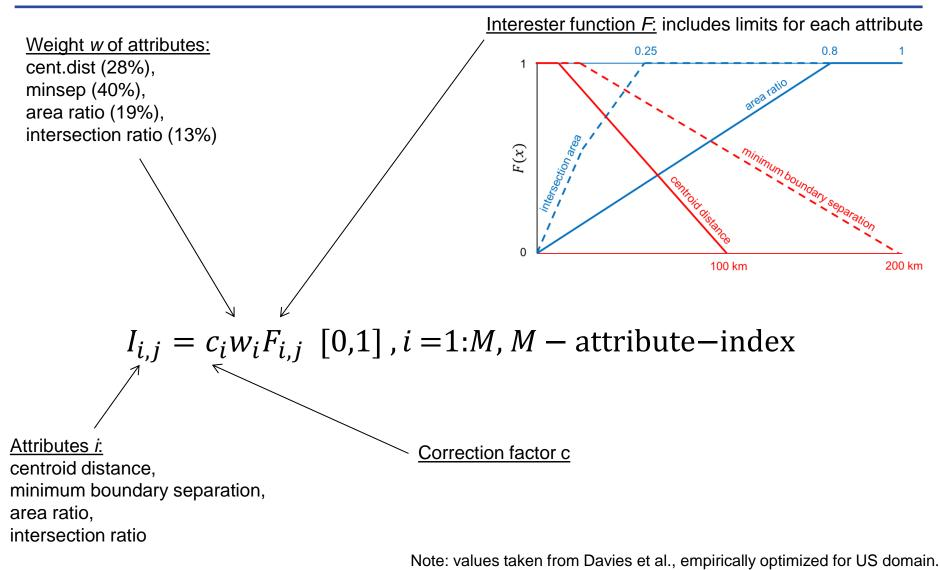




### **Median of Maximum Interest**

**Deutscher Wetterdienst** Wetter und Klima aus einer Hand







Deutscher Wetterdienst Wetter und Klima aus einer Hand



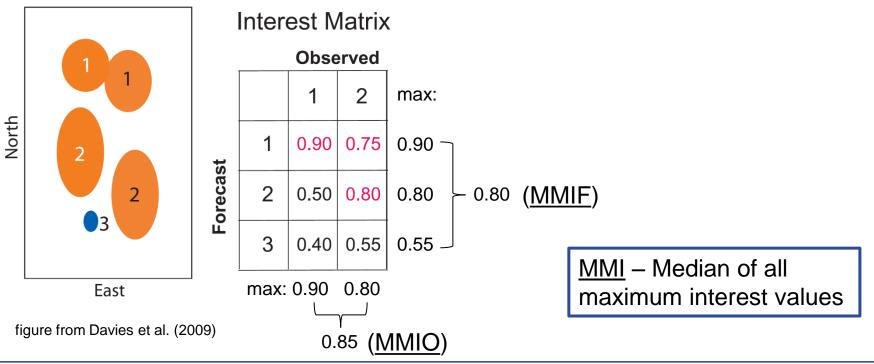
→ sum up to "total interest"

$$TI_{j} = \frac{\sum_{i=1}^{M} c_{i}w_{i}F_{i,j}}{\sum_{i=1}^{M} c_{i}w_{i}} , [0,1]$$

- F Interest Function
- w weights

i

- *c* factor of attributes
- *M* number attributes
- index interest function
- index object pair

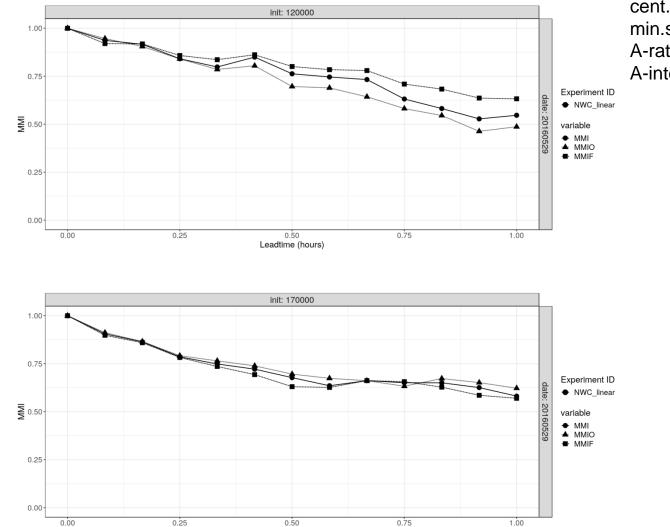




### **object NWC - single event verification**

**Deutscher Wetterdienst** Wetter und Klima aus einer Hand





Leadtime (hours)











### MMI is good because...

- Matching not mandatory, but possible
- (interactively) analysing multiple attributes simultaneously
- Easy and fast to aggregate
- summary Score for forecast quality
- info about false alarms & misses

Appropriate choice of weights and limits

However, ...

- detailed statistical study necessary, to estimate parameters empirically
- Sensitive "matching" behaviour, especially in case of many small objects (define clusters?!...)

- ➔ Any other shortcomings?
- ➔ perhaps depending on specific weather situation?
- ➔ e.g. how is the score working in case of convective events?

•

→ experiences?







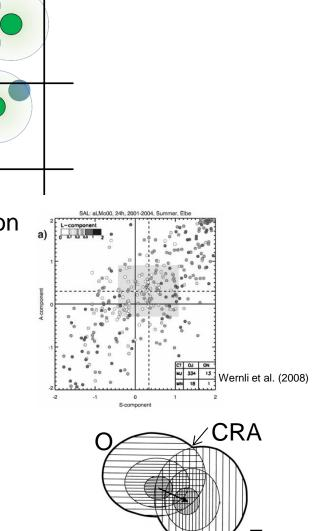


### Other methods?

- → "gridded objects" or "textures"
- → Structure (Amplitude) Location
  - → original data not available after Konrad3D detection
  - → classical amplitude not possible,
  - → alternative Location L1 necessary

### → CRA?

→ matching could be difficult for convective events







Ebert & McBride (2000)



	Observation	Nowcast	NWV	Combined
Grid-based	radar composite	det + 40 members	det + 40 members	det + 40 members
Object-based	Konrad3D from volume scans	det + 40 members (Konrad3D)	det + 40 members (Konrad3D)	det + 40 members (Konrad3D)

- huge amount of data  $\rightarrow$
- huge amount of identified objects  $\rightarrow$
- big requirement on existing spatial verification methods  $\rightarrow$
- How to (spatially) verify multi-model ensemble forecasts? (single member? Ok, but  $\rightarrow$ no real benefit)
- without increasing computing time too much (restrictions?)  $\rightarrow$
- $\rightarrow$ what about objects reaching the domain bounds? (large vs. small objects, domain size)
- also <u>neighborhood</u>...  $\rightarrow$









### Thank you for your attention!

Contact:

**Michael Hoff** Deutscher Wetterdienst Referat FE 15 Frankfurter Straße 135 / Strahlenberger Str. 17 (Omegahaus C) 63067 Offenbach am Main

E-Mail: michael.hoff@dwd.de Tel.: +49 (0) 69 / 80 62 -3416 Büro: E8.C.05 (Omegahaus C)







## Appendix





#### cell detection

#### simple and multiple-thresholding method from SCIT

#### 2D-cell detection from

Johnson, J. T., MacKeen, P. L., Witt, A., DeWayne Mitchell, E., Stumpf, G. J., Eilts, M. D., and Thomas, K. W. (1998). *The Storm Cell Identification and Tracking Algorithm: An Enhanced WSR-88D Algorithm.* Wea. Forecasting, 13:263–276.

#### **Connected-component Labeling**

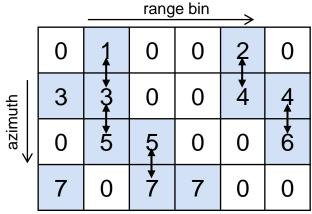
- row-wise determination of 1D features with soft threshold, i.e. slight shortfall is allowed for few pixels
- connection of 1D features for each pixels in between the rows with the help of adjacent matrix
- connected pixels define cells with new labels

	7	0	<b>*</b> 7	7	0	0	
Komponente			1D	1D-Features			

Komponente	1D-Features
1	1, 3, 5, 7
2	2, 4, 6



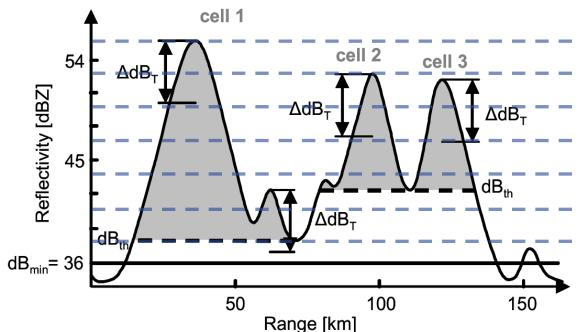






### Adaptive thresholding method (analog TRT, CONO, RDT)

- Determination of region of intense precipitation through thresholding with dB<sub>min</sub>
- Determination of subcells and their maxima starting from global maximum followed by stepwise reduction of threshold. A subcell must have a max-min difference of at least ΔdB<sub>T</sub>
- For each maximum, a minimum threshold dB<sub>th</sub> is determined so that subcell contains no more maxima



Hering, A. M., Morel, C., Galli, G., Sénési, S., Ambrosetti, P., and Boscacci, M. (2004). *Nowcasting thunderstorms in the Alpine region using a radar based adaptive thresholding scheme.* In Proc. 3rd Europ. Conf. On Radar in Meteor. and Hydrol., Visby,Sweden.

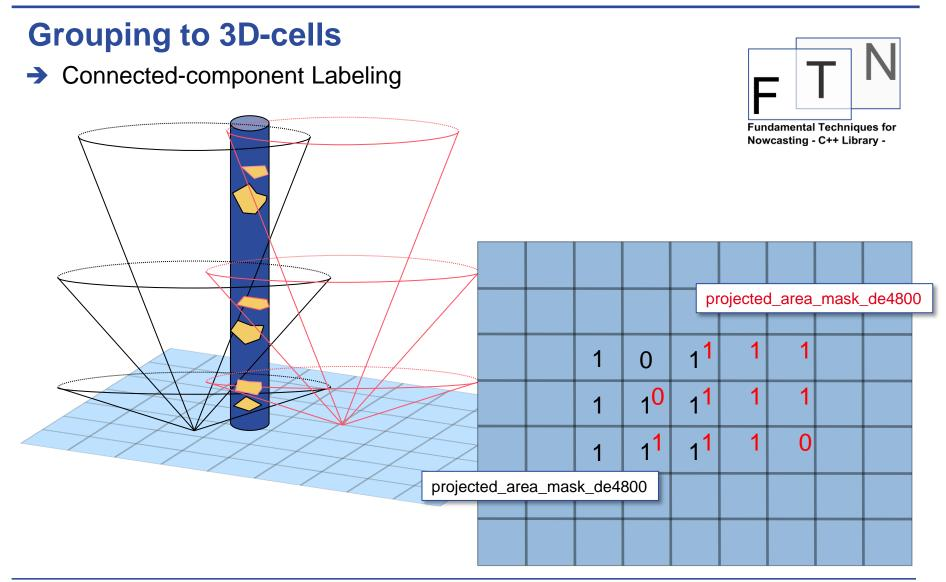




### cell detection

Deutscher Wetterdienst Wetter und Klima aus einer Hand











### **Object-Tracking**



### predecessor assignment

#### Tracking

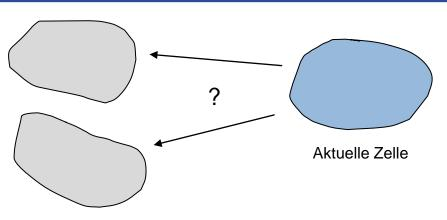
- ➔ assignment old cell to current cell
- → cells change structure and position
- ➔ Splits and Merges

#### Standard-Algorithm

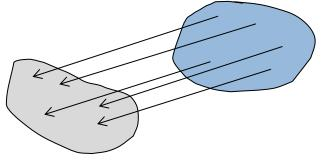
- Kuhn-Munkres-Method (Hungarian method)
- optimal match through minimization of sums of a cost function (here maximization)

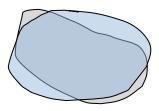
#### procedure

- actual cell is moved back with the help of displacement vectors
- Assumption: moved cell overlaps old cell
- → cost function: Intersection-Over-Union =  $\frac{\text{overlap area}}{\text{union area}}$





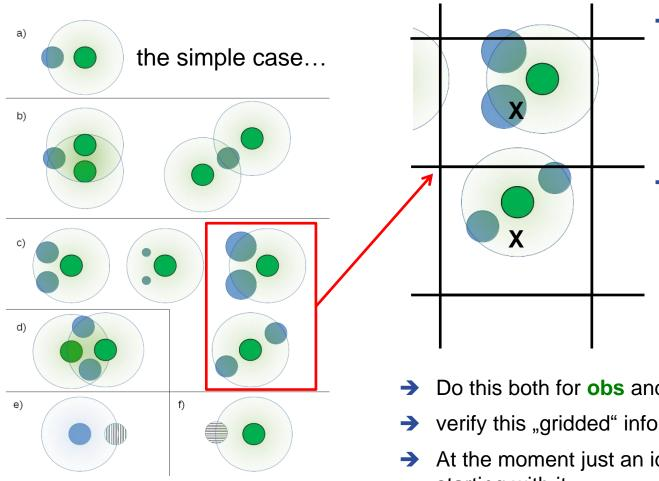








### For some situations, matching becomes a big problem:



- Determine objectrelated properties as "averages" in a local neighbourhood around a fixed location X in space
- e.g. #objects > thresh,  $\rightarrow$ area > threshmean distance betw. obs & sim objects lightning activity Echo tops/base
- Do this both for **obs** and **simulations**
- verify this "gridded" information locally at X
- At the moment just an idea, we are currently starting with it.







### Neighborhood (minor priority)

#### Deterministic

- FSS
- Minimum Coverage
- Fuzzy Logic
- Fuzzy Logic with joint Probabilities
- Multi Event Contingency table
- Pragmatic approach
- Stein & Stoop cont. table

#### Ensemble

- Single member verification (ok, but time consuming and no real benefit from using an ensemble)
- Neighborhood Ensemble Probability (NEP; Schwartz et al. 2010)
- In consideration: Spatial-Temporal FSS (LeDuc et al. 2013)
  - Significant additional info?
  - Difficult to summarise in meaningful plot, esp. for 5 minute data.
- Other methods?



